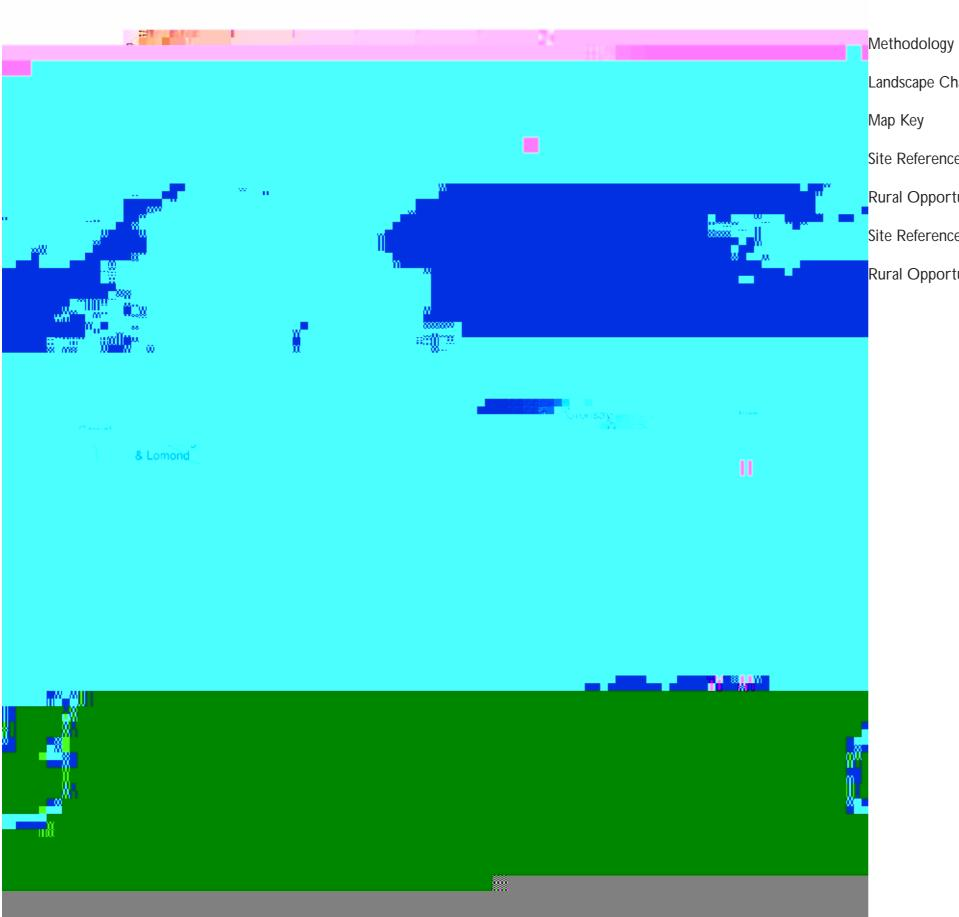


C e



ı	Methodology	2-3
	Landscape Character - Kintyre Peninsula	4-5
	Map Key	6
	Site Reference Map - North Kintyre	7
١	Rural Opportunity Area Assessments, North Kintyre Sites 1-7	8 - 21
	Site Reference Maps - South Kintyre	22
	Rural Opportunity Area Assessments, South Kintyre Sites 1-24	24-71

La d ca e Ca ac S d

3

A adBe LadcaeCaac Sd

planting (associated with existing trees, woodland or other shrubs) to screen development;

i 7cbg|XYf |a dcfhLbhj |YkgZca f|X| Y!hcd WUgHU fcUXg"

Upland Forest Moor Mosaic LCT

H\Y_YmWUfUMMf [gh]WgcZh\]g `UbXgWdY`WUfUMMf 'hmdYzfY'Yj Ubhihc 'h\Y' study, are:

i I d'ubx'd'uh'u k jh fei bxyxf jx ygwwu [mei hwedg ubx' ub]ff y i 'uf dfe ú'y/
i I d'ubx'e wg/
i K jbxjb [buffek ['ybg'ubx'k]xyf f j yf j u'yng/
i 91 hybgj yz uf [ygwy a cguwezzef ygfmd'ubhujebg'ubx' ga u''uf yugezed yb a cef 'ubx/
i Be úyxvei bxuf]yg/
i Jyfmzk vi]xjb [g'ewwgebu]ge 'uhxxxk y'`]b [geb yx] yg'
cza cef/
i @hhy uwwgg/fe uxg mal]wimz ``ek g\efy]byg/
i 8 yfy]wege uhxxwhu yg ubxzafa vi]xjb [g'

The main landscape issues that need to be considered, with regards to h\YdfcdcgYX\mdYcZXYjYcda Ybhžk Jh\Jb'h\Jg'UbXgWdY'mdY'UY.

- i 7 cbgYfj Uhcb cZh\YbUi fU WUfUMYf cZgYbglhj Yž undeveloped shoreline landscapes;
- i 7 cbg|XYfUn|cb cZh\Y |a dUMicZUbmbYk Vi] h XYj Ycda Ybhcb h\Y j]Yk g Zca cddcg|hY g\cfYg/
- i 9bgi fYih\Uh'U`bYk XYj Ycda Ybh|g\UgcVJUhXk Jh\ VfcUXYUZd`Ubh|b['UbX'h\UhdfcdYfh]Yg'k Jh\ 'Ub' PQ#10

Dece be 2009


La d ca e C a ac e - K e


La d ca e Ca ac S d

; =gc`UYX`[fcidg`cZVi]`X]b[g`UbX`ZIfag'UbX` ; CdYb``UbXgWdY`k]|h``ZVk`lfYYgžVUWYX`VmgHYYd`accf`UbX`f]X[Yg'

The main landscape issues that need to be considered, with regards to the proposed type of development, within this landscape type are:

- ¡ H\Y`cdYb``UbXgWdY`a YUbg`Yl]ghlb[`Vi]`X]b[g`UfY`j]g\VY`cj Yf``cb[` X\g'UbWg`l` bYk `Vi]`X]b[g`g\ci `X`VY`UWka dUb]YX`VmYl hYbg'j YzhfYY` planting (preferably mixed, broad-leaved species); and
- ; 5jc|XVi|ThXYjYcda Ybh]b'i d'UbX'UfYUgzdUfh]W'UfmbYUffcWm outcrops or on the coastal cliffs, where it would be particularly dfca]bYbh'UbX'ci hcZ_YYd]b['k]h\'h\Yk]XzbUh fU'WUfUMYfcZh\Y'UfYU'





Dece be 2009