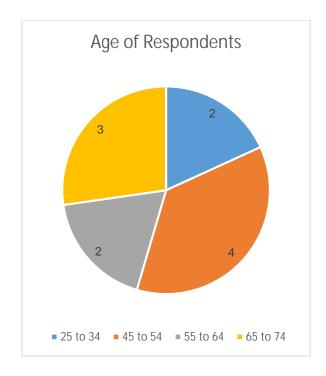
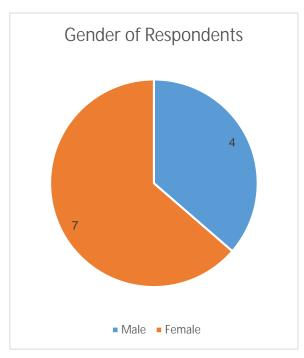


How good is your place? Area wide engagement results using the Place Standard Tool

Between May and October 2019, the Community Planning Partnership (CPP) used







### Thematic areas by lowest score to highest score

Thematic Area	Average Score
Moving Around	2.7
<u>Public Transport</u>	2.8
<u>Social Contact</u>	3.3
Work and Local Economy	3.4
Play and Recreation	3.6
Facilities and Amenities	3.7
Streets and Spaces	3.8
Traffic and Parking	4.1
Housing and Community	4.3
<u>Influence and Sense of Control</u>	4.6
Identity and Belonging	5.0
Care and Maintenance	5.0
Natural Space	6.1
Feeling Safe	6.1

## Q1. Moving Around: Can I easily walk and cycle around using good quality routes?

	11 res	ponses	in total	- Avera	ge Sco	re <b>d</b> 2.7	
Score of 1	Score of 2	Score of 3	Score of 4	Score of 5	Score of 6	Score of 7	No
							response
3	4	1	1	1	0	1	0
responses	responses						

#### Comments

Busy main road from here to nearest town, would not feel safe walking/cycling

I live at Dunadd, walking paths were put in at great expense but most of the paths are unusable as they are overgrown with weeds or complete bogs as grass and reeds were just strimmed to create the paths.

Q2. Public Transport Does public transport meet my needs?

11 responses in total-

# Q3. Traffic and Parkin® traffic and parking arrangements allow people to move around safely?

	11 res	ponses	in total	- Avera	ge Sco	re <b>01</b> .1	
Score of 1	Score of 2	Score of 3	Score of 4	Score of 5	Score of 6	Score of 7	No
							response
1	2	0	4	1	1	2	0
responses	responses						

#### Comments

Cars parked on pavements
No walkway or payement between Bridgend and village school or church

## Q4. Streets and SpaceSo the streets and public spaces create an attractive place that is easy to navigate?

### 11 responses in total-Average Score 3.8

Score of 1 Score of 2 Score of 3 Score of 4 Score of 5 Score of 6

### Q5. Natural SpaceCan I experience good quality green spaces?

	11 res	ponses	in total	- Avera	ge Sco	re <b>c</b> 6.1	
Score of 1	Score of 2	Score of 3	Score of 4	Score of 5	Score of 6	Score of 7	No
							response
0	0	1	1	0	2	7	0
responses	responses						

#### Comments

### Fields upon fields for miles:)

Ready access is available to the unspoiled countryside in this area. A few landowners - or their agents - make access difficult by locked gates and inadequate pedestrian access. Some of the private forestry companies are open to this criticism, in contrast to the Commission.

That's the best thing about living here - the amazing outdoors with sea life, bird life, biodiversity diffetaltemsyonly dldnlytr b, i(s)-1.3 (e)-3 (a lif)10.5 (e)] ITQq72.48 47:.3 (,)9.48 474.84 4 b 3 (a)2. (rit50 0 11.04 2h(e)]

### Q6. Play and Recreatiocan I access a range of places for play and recreation?

	11 res	ponses	in total	- Avera	ge Sco	re <b>3</b> .6	
Score of 1	Score of 2	Score of 3	Score of 4	Score of 5	Score of 6	Score of 7	No
							response
2	1	1	4	2	0	1	0
responses	responses						

#### Comments

A play area which is accessible all times of the day/year in Kilmartin (this is nearer to where we live than Kilmichael Glassary) would be great

Excellent kids park

For kids there is one small play park adjacent to the school, there is nothing else.

Need walking, cycle, bridal paths and public transport from Dunadd to safety access recreation facilities.

None within walking distance

Very little provision exists. It is a rural area, so apart from the village play park - provided with the use of windfall village funds - there is zero provision, none for teenagers.

things I need to , libraries, health

.7	
of 7	No
	response
	0
ses	responses

I don't think they do or even will there little I see the local authority being able to achieve at a reasonable expenditure.

Lochgilphead, sadly, cannot be described as thriving, compa72.4 -0 0 4areW nBT-0tref (ill t)-3thn(b)

# Q8. Work and Local Economy: there an active local economy with good-quality work opportunities?

	11 res	oonses	in total	- Avera	ge Sco	re <b>3</b> .4	
Score of 1	Score of 2	Score of 3	Score of 4	Score of 5	Score of 6	Score of 7	No response

es onse

Q9. Housing and Communit to the homes in my area suppthre needs of the community?

11 responses in total-

# Q10. Social Contads there a range of spaces and opportunities to meet people?

	`	-	1 (1 /	( ) (	, ,	`	· I
	11 res	ponses	in total	⊢ Avera	ge Sco	re <b>3</b> .3	
Score of 1	Score of 2	Score of 3	Score of 4	Score of 5	Score of 6	Score of 7	No
							response
2	2	1	2	4	0	0	
responses							

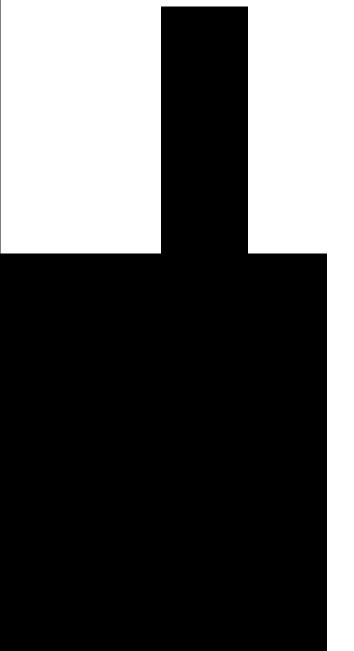
# Q11.Identity and Belongin@oes this place have a positive identity and do I feel I belong?

	11 res	ponses	in total	- Avera	ge Sco	re <b>c</b> 5.0	
Score of 1	Score of 2	Score of 3	Score of 4	Score of 5	Score of 6	Score of 7	No
							response
0	0						
responses							

### Q12.Feeling SafeDo I feel safe here?

	11 res	ponses	in total-	- Avera	ge Sco	re off.1	
Score of 1	Score of 2	Score of 3	Score of 4	Score of 5	Score of 6	Score of 7	No
							response
0	1	0	0	1	2	7	0
responses	responses						

### Comments



### Q13.Care and Maintenancere buildings and spaces well cared for?

Score of 1 Score of 2 Score of 3 Score of 4 Score of 5 Score of 6 Score of 7 No			11 res	ponses	in total	- Avera	ge Sco	re <b>c</b> 5.0	
	S	Score of 1	Score of 2	Score of 3	Score of 4	Score of 5	Score of 6	Score of 7	No response

0 responses

## Q14.Influence and Sense of Control I feel able to take part in decisions and help change things for the better?

11 responses in total- Average Score of .6								
Score of 1	Score of 2	Score of 3	Score of 4	Score of 5	Score of 6	Score of 7	No	
							response	
0	1	1	4	2	1	2	0	
responses	responses	responses	responses	responses	responses	responses	responses	

#### Comments

Good community council and a small close knit community!		
No!		

Widespread suspicion is that a lot of planning decisions are influenced by local pressure by a small number of high profile commercial operators rather than the co36 Tm6568(N)0.7 (o)-9.6 (!) IETQq7.

What are the main issues and priorities for change that you have identified?

Affordable houses, better footpaths and cycle ways, more rewilding

Better play facilities in villages such as Kilmartin Amenities in village locations

Footpaths / cycle paths and public transport

Improvements in Lochgilphead to attract more tourists and shoppers. Lovely wee town but looking a bit run down and shabby at the moment.

Lack of public transport and safe routes for walking, cycling and horse riding.

Parking at Kilmichael school. Cycle paths. Potholes in the road.

Pedestrianised access link between both parts of the village and improved / better care of the area to make it more presentable to visitors, tourists and residents.

What actions could be taken to deal with these?

Actions are already being taken- grants awarded to improve front green and spruce up the Main Street.

Better control of forestry with higher proportion of broad leaves creating wildlife corridors. Reduction of hill sheep farming and planting more native broad leaves - increase biodiversity and soak up carbon.

Build and improve

Busses that stop to take people to and from Lochgilphead. Dedicated cycle/walking /bridle path that does not entail using main A road.

Unfortunately the answer is to spend a little more from the council budget on making the area look well-kept and attractive, but it's obvious there are no funds for this. If started its possible it could be self-generating with a little interest from the community.

Produced by the Argyll and Bute Community Planning Partnership, January 2020 – based upon the Place Standard Consultation Engagement which took place between May and October 2019.

Please contact <a href="mailto:cppadmin@argyll-bute.gov.uk">cppadmin@argyll-bute.gov.uk</a> for further information.



#### Icon Credits:

Moving Around, Public Transport, Streets and Spaces, Natural Space, Work and Local Economy, Social Contact, Identity and Belonging, Feeling Safe, Care and Maintenance and Influence and Sense of Control: Icons made by Freepik from <a href="https://www.flaticon.com">www.flaticon.com</a>

Traffic and Parking, Housing and Community: Icons made by Smashicons from www.flaticon.com

Play and Recreation: Icon made by Monkik from www.flaticon.com

Facilities and Amenties: Icon made by  $\underline{\text{Vectors Market}}$  from  $\underline{\text{www.flaticon.com}}$